

Landscape Photography by Dick Golobic

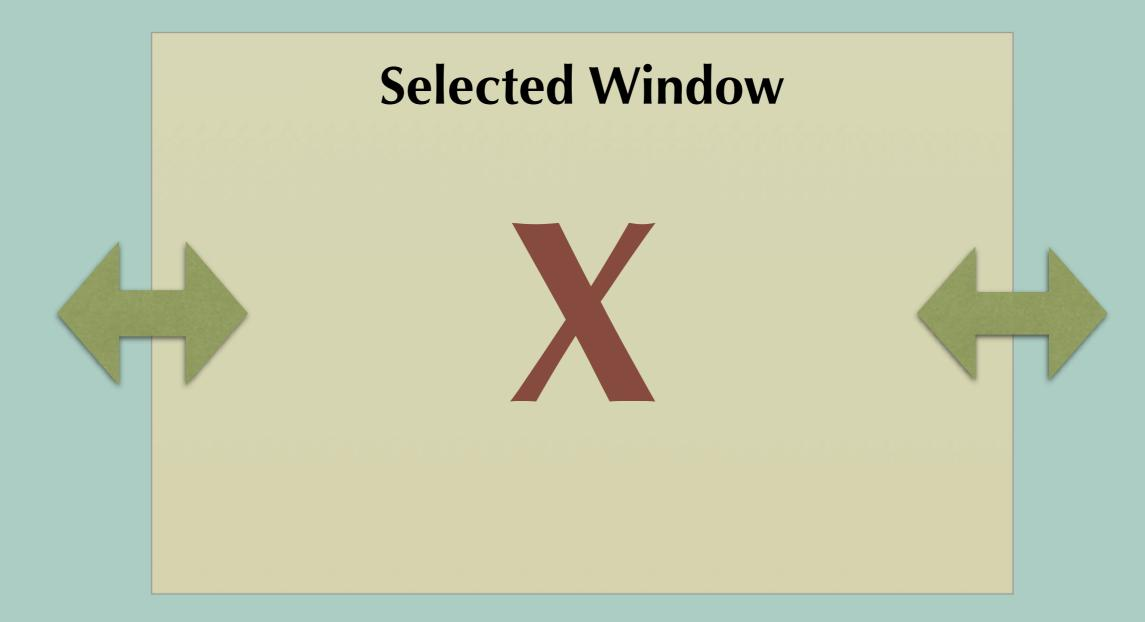
The ideal landscape would be 100% natural with no man-made objects and would be...

Quiet Pastoral Tranquil Rustic Serene Idyllic

Using most of Ellen's Composition Points...

Light Framing Leading Lines Textures & Patterns Color Viewpoint etc.

Big Picture






...where I visualize a window and then work sides in the viewfinder cropping to add elements that enhance the photo or to eliminate distracting elements.



#8 Cotton Dike

Cropped wide to include sand trap and extra water





Then I visualize smaller windows in the original bigger window to crop into interesting details rather than cropping into photo in post and losing fidelity.




Cypress Swamp, North Myrtle Beach, SC


Morning Light... get up early and you will usually be rewarded.

























North Cascades NP (top) and Wenatchee River, Leavenworth, WA





Hurricane Ridge, Olympic NP, WA





Morning Sequence... at Oxbow Bend in the Grand Tetons.
















Sunrise Sequence... at Sunset Beach, North Carolina.















Evening Light... eat early or eat late.

Crater Lake, OR

Dataw Island














5 images of Dataw Island Marina in the PM














Sunset in Grand Teton NP, WY





Dataw Island


Mid-day photos... can have qualities of their own, like beautiful blue skies.













Jerome, AZ

Crater Lake, OR

Yosemite, CA









Framing & Foreground... for depth of field.

Great Smoky Mountain NP, TN

Dataw off #9 Cotton Dike



Horizon/ Background


Middle Ground


Foreground


Landscape photos achieve depth-of-field with...


















#9 Cotton Dike

Dataw Island... golf and so much more.

Dataw Entry Garden






Dataw #3 CD, #10 MR and #16 Tee CD













Dataw - Sams Family Cemetery





Dataw Island

Next 4 images birds as part of Dataw landscapes


















Trees... the vertical landscape.




Northern California Redwoods





North Cascades NP, WA





Monticello, VA










Great Smoky NP, TN & NC




Western United States... National Parks and beyond.

Sedona, AZ

Falls run-off near Crater Lake, OR



Mirror Pond of Deschutes River, Bend, OR




In Olympic NP, WA






Capitol Reef NP, Torrey, UT








Capitol Reef NP, Torrey, UT









South of Cooke City-Silver Gate, MT





Gardnerville, NV with Sierra Nevada Mountains

South of Hood River, OR



South of Hood River, OR




Friday Harbor, San Juan Islands, WA




Eastern Oregon near Baker City











3 images from Zion NP, UT








Oregon Coast near Cape Perpetua Scenic Area





Bryce Canyon NP, UT










Meeting Street south of Broad, Charleston, SC









The End in my favorite National Park, Grand Teton NP, WY

an with

Landscapes provide a vast canvas...